

# Walking Around Tleida

# Star! Walking Around Ileida

Photo of the group.

# St. Joan Square.

In this very square there are some stairs leading up to the **Court of Lleida**. Go to see it by taking the stairway.

You will notice it is a modern buiding whose shape follows the hill where the **Seu Vella** is located.



# A riddle !!!

With swords in hands With passion they fought To defeat the Romans. And save the town. Who were they ?








#### Go, find them and take a photo.

# Photo.




You'll see the church and next to it, a plaque saying Gaspar de Portolà is buried inside.

But, who was he?

### A riddle!!!

2. 3. 4.



Go down towards the river bank. You'll see the building of La Fundació La Caixa. Go inside to see the exhibition on...

Choose one of the photos/painting/sculpture and write the reason why you like it.

If you had to write one adjective to describe it, just one, which one would you choose ?





In Medieval times, Men of Fight, with armours, shields and sword, defended with courage and pride their lands, castles, people and Lord. This is the name of the street. Go there.

Along this tour, you will find some street names related to medieval jobs. Write the names down and their translation in English. Try, at least!! 1.

Image.

Title: .....

Look for the Morera House, called: De La Lira.

Because of its originality, the Morera house, built in \_\_\_\_\_\_, is a unique example of Catalan Modernism.

Recently restored, it is also known as La Lira House because of the lyre decoration on the façade.

Once outside, go towards the left to find the former Hospital de Santa Maria.

What's its name nowadays?

Which architectonic sty style does it belong to ?



Do you remember how these arches are called in Catalan?

Stairs again. Go up and count them. How many are there ?

You will see some lights hanging from the walls, one of which is hold by an animal. Which animal is this?

Opposite the Hospital of Santa Maria there is a huge building . Which one ?

Which virgin is there inside ?

However, another virgin is worshipped her. La Verge del Blau or the Virgin of the Bruise.



What does the legend say about it?

Go once again to the street you were before. Find a place called El **Peu del Romeu**. What's its name nowadays?

What is it used for ?

This place is connected to the Legend of St. James. Explain what happened.





But, as you already know, Lleida includes many Modernist-type constructions. Modernist-style building which is outstanding because of the artistic treatment of the façade. The most important features are the bay window, the balconies and the stone floral motifs on the ground floor.

Write the name.



As you go up the street, on your left you will see **St. Jaume (James ) square.** As you may know , in Lleida we celebrate The Pilgrimage of St. James , when boys and girls carry Chinese lanterns.

When is it celebrated ?

Go up the street and on your right you will see a church. What's its name ?

When is it celebrated ?

As you go up the street, you will find **el Roser** on your left. Pay attention and answer the following questions:

Which king was ruling Spain when it was built?

What is the image you have below on the right?





Without forgetting the fountains in the **Plaça de la Catedral**, **Plaça de Sant Francesc** and **Plaça de Sant Joan**.

Take as many of these photos as you can.

A walk through the old town will take us back to the 18th century, when monumental fountains were built to supply the city's inhabitants with water from the underground reservoir. You will see.

- Font de Sant Llorenç,
- Font del Roser,
- Font del Hospital,
- Font de la Costa del Jan,

Photo.

As you go up this street, take one of the last streets on your right, Carrer Companyia, to find the Plaça del Seminari. You will see an arch by the end. Go through it into **Plaça Mestre Joan Serra**.

What can you see in the middle of the square hidden among the bushes?





Ilerda. Annus MDXXV. Enric Garsaball, Museu d'Art Jaume Morera

#### DID YOU KNOW?

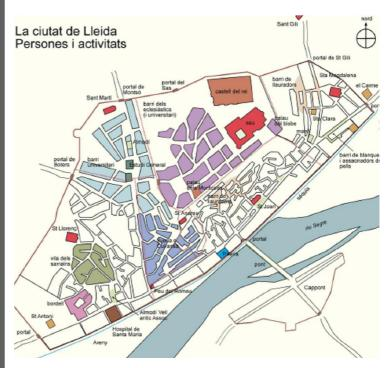
In Medieval Times, all the quarter on the right of Carrer Cavallers (Knights street) was the Jewish Quarter, while the quarter on the left was the Muslim one.

The Jewish quarter was placed within the present Plaça del Seminari, the Carrer de la Jueria and Costa del Jan, always above the High Street. These streets were narrow and really busy at that time, and protected by walls!!!. The quarter was *La Cuirassa*.


The Muslim quarter was placed between the Carrer la Palma and the Carrer dels Carmelites, in the present streets:

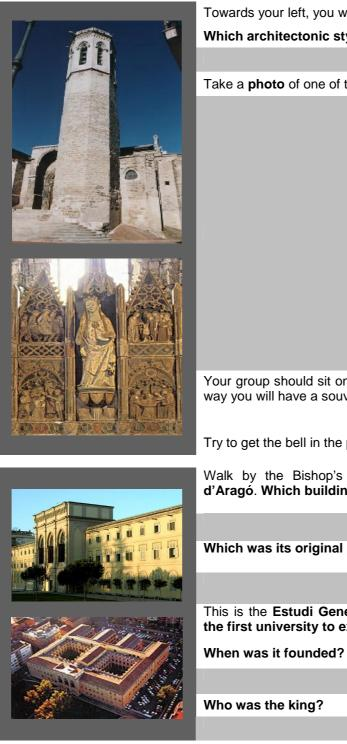
> Carrer Nou, Carmelites, Lluís Besa, Sant Crist, Descalços, Escaletes de Sant Llorenç, Plaça de Sant Josep, Llopis, Obradors, la Palma, Almodí Vell, Plaça de la Catedral, Moriscot I de la Mesquita.

In the next map, paint both quarters in different colours.



Lleida in Medieval Times






Towards your left, you will find **Sant Llorenç**, the church. Which architectonic style is it?

Take a **photo** of one of the **gargoyles**.

Photo.

Your group should sit on the stairs and have a photo taken. This way you will have a souvenir !!

Try to get the bell in the picture!!!



Walk by the Bishop's palace until you get to the Rambla d'Aragó. Which building have you got in front of you?


Which was its original purpose?

This is the Estudi General, Studium Generale in Latin. It was the first university to exist in Catalonia.

Near you can see other Modernist-type constructions. The Balash houses. Complex of three two-storey buildings with galleries, by the architect Morera (1914). The use of marble, the stuccoed floral compositions and the carpentry are worthy of mention.



Go up Rambla d'Aragó, through Plaça Cervantes and keep on walking until you get to Sant Martí church. As you may know, nowadays it is the Museu diocesà, a museum which contains religious pieces of art. Go inside and try to find the only thing which is not religious.



And the chucrhc? Which architectonic style is it ?

Once outside, in the same Sant Martí street you will see one of the doors to the Medieval walls.

How many were there ?





Next to the church, there is a building which is a museum at present.

This building used to be the warehouse of the Almodí, where wheat for making bread would be stored.

It is a Romanesque/Gothic style construction built between the 14th and 15th centuries. On the façade, a lintel led doorway can still be seen, high up, which facilitated the loading and unloading of grain.

Write the name of the museum.





Walk down the street to find the building in the photo next to these lines.

How is it called?


What is it used for nowadays?

Walk to your right so as to find the Plaça del dipòsit.

With the establishment of the **Estudi General** (*name by which the city university was known*) this place became a kind of campus, and the old corn exchange warehouses around it became the different colleges.

In the 18th century, when the Estudi General had been closed because of the War of the Spanish Succession, the Pla de l'Aigua had a new function as an underground tank in order to regulate the water supply to the whole network of public drinking fountains.

Photo.



## DID YOU KNOW? DIPÒSIT DEL PLA DE L'AIGUA.

What can you see in the middle of the square ?

There is a large underground reservoir in the heart of Lleida that was built in 1784 to supply the city with drinking water and thereby overcome the deficiencies of Medieval installations and fight epidemics. It was fed with water from the Pinyana Canal and supplied to the city's inhabitants through five monumental public fountains: Font de l'Ensenyança, Font del Roser, Font de la Catedral, Font de Sant Francesc and Font de Sant Joan, also called the Fountain of the Mermaids.

The reservoir, which has a capacity of 9 million litres, is commonly known as the Water Cathedral, as the tank is spectacular, with a square floor plan of 1,000 square metres and depth of 12 metres. The construction also contains 25 pilasters supporting a 6-nave vault with 30 arches.

| And Doctor Flemming<br>Ricerd Brives<br>8 Junit Control of the second |   | Piero | Constraints of the second sec |
|--|---|---|---|
|  | P P P P P P P P P P P P P P P P P P P   | Avinguda de Valéncia  | Fira de   |
| <ul> <li>XX Mercar ted Pio. 1020</li> <li>XX Mercar ted Pio. 1020</li> <li>Orator de Nostra Senyora dels Colors. S. XMI</li> <li>Capella de Sant Jauma. Feu del Romeu. S. XV</li> <li>SA Capella de Sant Jauma. Feu del Romeu. S. XV</li> <li>SA Antia mistoris Provincial de Livita</li> <li>Esplésia de Sant Perez. S. XVII</li> </ul>   | Anths Ediths Foces<br>Gasa Menduo (9) O<br>Pateu de la Paerta. S. )<br>Proces de la Paerta. S.<br>Proces de la Paerta. S<br>Editiol Anta Paerta 19<br>Editiol Atua Historia   | 김 후 날 이 한 후 🛄 🖇   | Audo Govern Drift.<br>Audo Govern Drift.<br>Palaru So la Dipudac<br>(1)<br>Aud Drift Enro Grant<br>Casa Wielle, S. X7   |
| <ol> <li>Santuar (ce Santa Twrester a. 1920)<br/>ac/N</li> <li>Econsulton (seria, Twater Municipal<br/>7-3000</li> <li>Econsulton (seria, Twater Municipal<br/>a. Computer Volumentia (seria) (seria)</li> <li>Costas Munica (da Balaech, 19:4)</li> <li>Gasta Munica (da Balaech, 19:4)</li> <li>Antiba Escola da la Cabard Estavitsi (Mont de Flaid, 1966)</li> </ol>  | Antige Cases do la Maternizet. 1660-1664 (04)-1661-1006<br>BRUMMERA PZINCE dP LIV (16)<br>Presa Egitempe. 1945-50.<br>Antic Co-Heg Con Ed Marte. 1943<br>Egitela de la Sang. S. XV<br>Egitela de la Sang. S. XV<br>Case Mart. 1901<br>Case Mart. 1901 | Casa Micros. 1913-11<br>Casa Micros. 1913-11<br>Antic Convert de Santa Clara. 1773<br>Antic Convert de Santa Clara. 1773<br>Antic Banc d'Espanya. 1905<br>Antic Banc d'Espanya. 1905<br>La Calecra Vice. S. XVII<br>Casa Mozife Gameri, S. XVI<br>Besedeebe Benc di S. Cr   | L. S. K.L. Sala d'Arquevilopte<br>de Linbarta. 1919<br>Itzana. 1919<br>1950)  |

Plànol de TURISME DE LLEIDA - Major 31, bis - Tel 902 250 050 - Fax 973 700 480

#### Walking around Lleida. Pàgina 12